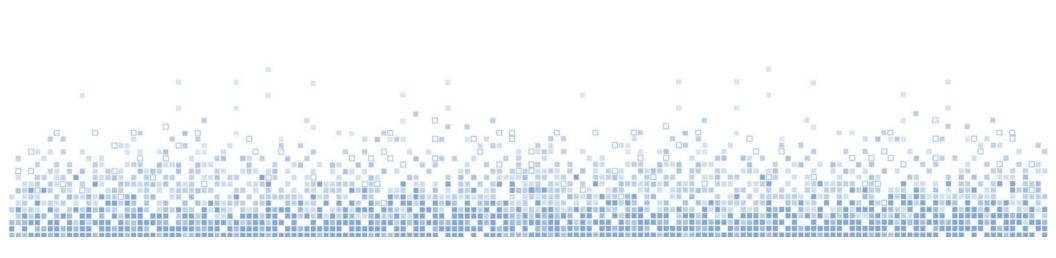


UK eLoran Status

Dr Sally Basker

14 October 2009



The General Lighthouse Authorities of the United Kingdom and Ireland





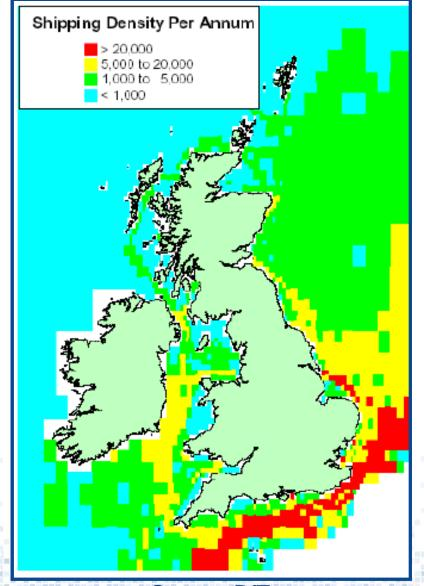
Statutory Service



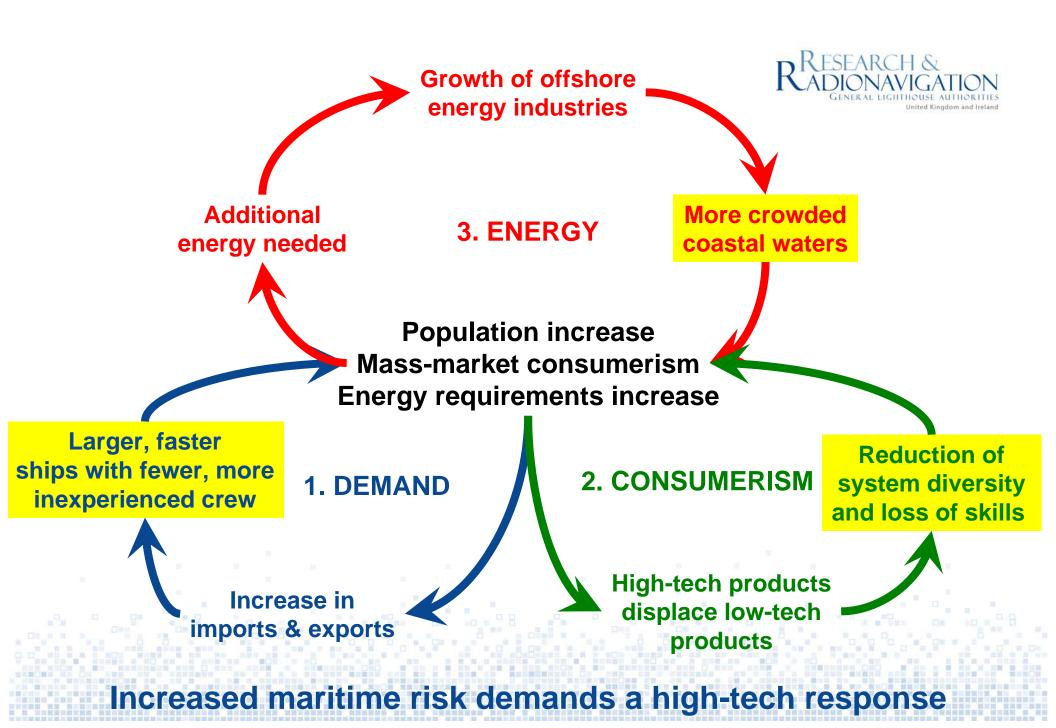
Emergency Response	Mark wrecks and remove if necessary
Prevention	Provide aids for general navigation
Inspection	Superintendence and management of all aids to navigation

A uniquely challenging environment





Source: DfT





Probe slams errors that led to Riverdance grounding 3 September 2009



Holey ship Damaged boxship Nikita arrives home 2 September 2009



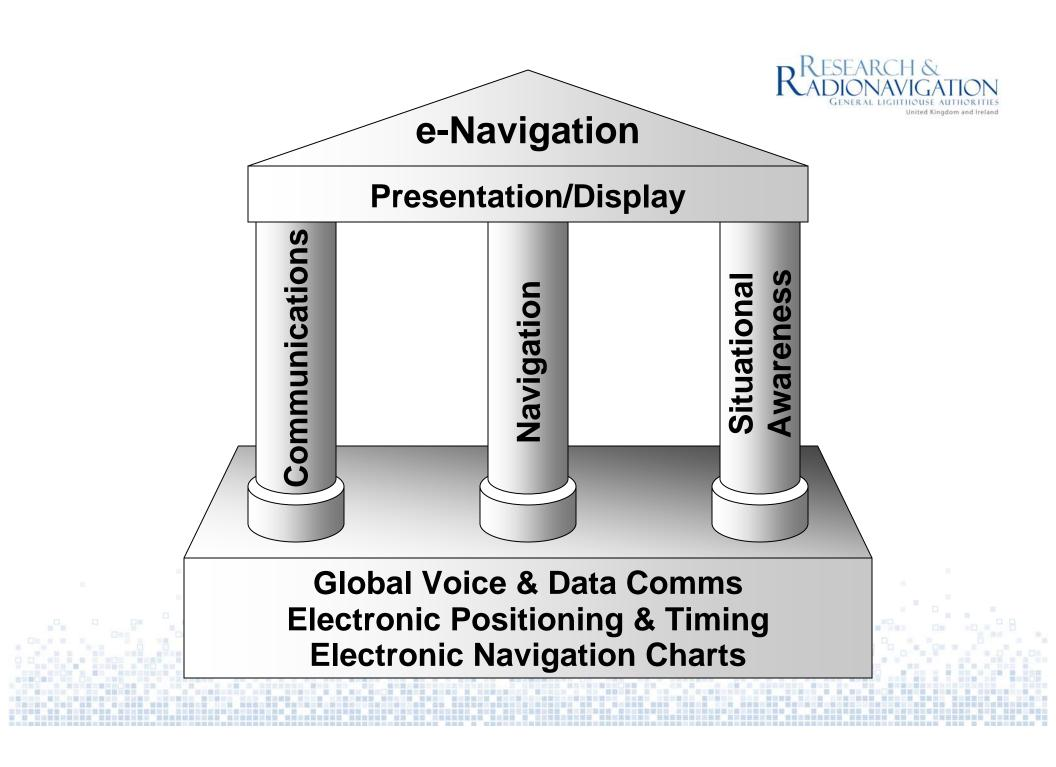


Naphtha tanker collision raises safety fears over Malacca Strait. Search continues for survivors as explosions rock vessel following collision with bulker 20 August 2009

Source: Lloyds List, Digital Seas,



e-Navigation is the harmonised collection, integration, exchange, presentation and analysis of maritime information onboard and ashore by electronic means to enhance berth to berth navigation and related services, for safety and security at sea and protection of the marine environment





Department for **Transport**

Binistry of Defence






















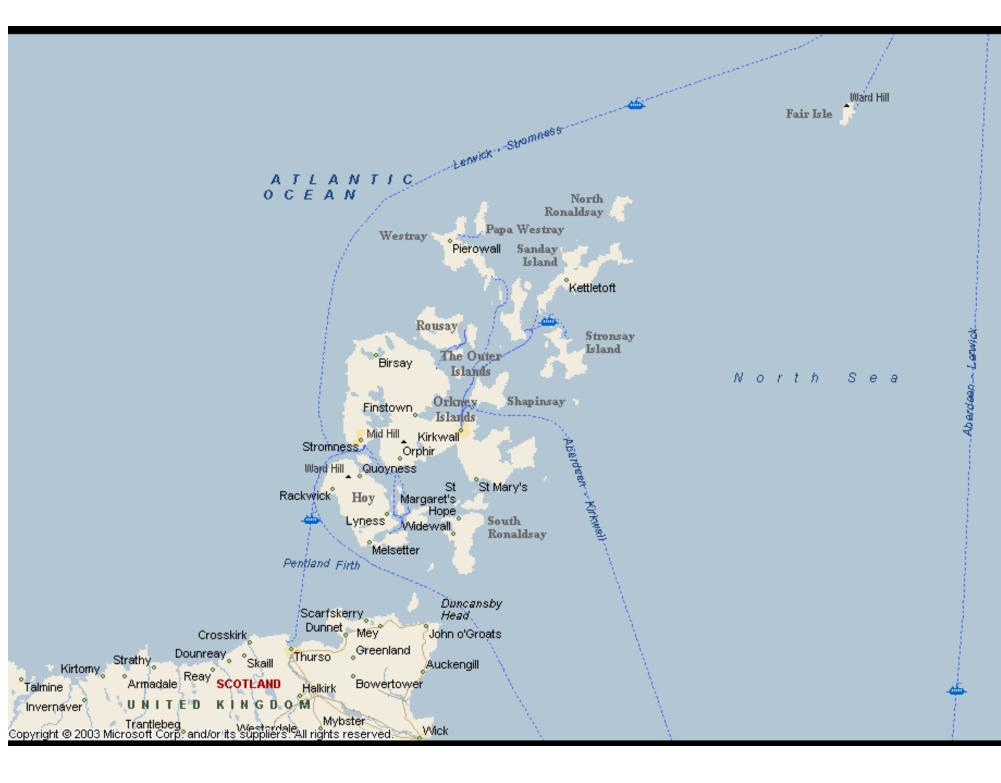
TECHNOLOGY











University of Nottingham



- Urban Trials 2005/06
- Urban Trials 2007/08
 - UG MEng Final Year Project
- L&T KTN EPSRC CASE PhD with GLA
 - Enhanced Loran Data Channel Performance and Integrity
- MSc Projects 2009/10
 - Investigation of the use of eLoran for Road Users (with TRL)
 - Use of eLoran on Large Naval Vessels
- UG MEng Final Year Project 2009/10
 - Urban positioning using eLoran